






left. Market Bridge; proposed figure-ground site plan showing interlocked public spaces. Bath, UK. North, up. right. Market Bridge; plan oblique view from west-south-west.






top. Walcot Street elevation; view from west. right. Parsons Alley Arcade entry; detail.




top. Elevation to River Avon; view from east. bottom. Saint Michaels Ground and Column. Detail from plan oblique from west-south-west.



Elevation to River Avon; view from east. Detail showing tower (at left) and waterfront opening (at right) to Parsons Alley Arcade.









Bird's eye view: at left, Cattle Market; center, Hilton Hotel; right, The Podium with Bath Central Library and Waitrose grocery store. [source: Bing].